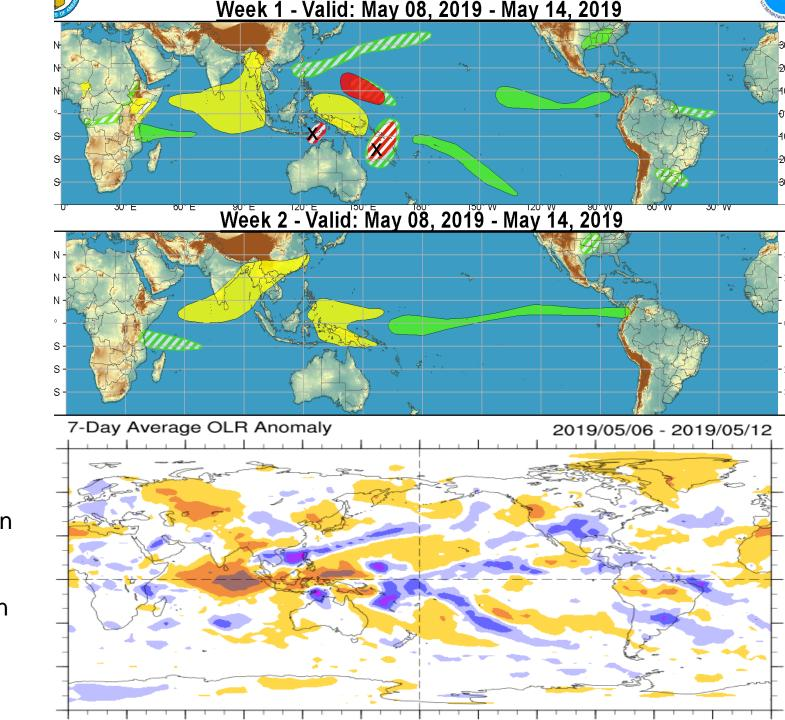
Global Tropics Hazards And Benefits Outlook <u>5/14/2019</u>

Brad Pugh & Nick Novella

<u>Outline</u>

- 1. Review of Recent Conditions
- 2. Synopsis of Climate Modes
- 3. GTH Outlook and Forecast Discussion
- 4. Connections to U.S. Impacts

Outlook Review



Cool shading More clouds/rain

Warm shading Less clouds/rain

Synopsis of Climate Modes

ENSO: (May 9, 2019 Update)

- ENSO Alert System Status: El Niño Advisory
- El Niño is likely to continue through the Northern Hemisphere summer 2019 (70% chance) and fall (55-60% chance).

MJO and other subseasonal tropical variability:

- The MJO continued its eastward propagation over the Pacific Ocean.
- Dynamical models indicate that the MJO is likely to continue shifting east over the Western Hemisphere (Phases 8 and 1) during the next two weeks.
- The MJO is expected to elevate chances for tropical cyclone development across the East Pacific. A delay in the onset of the Indian Monsoon is expected until MJO re-emerges over Indian Ocean at the beginning of June.

Extratropics:

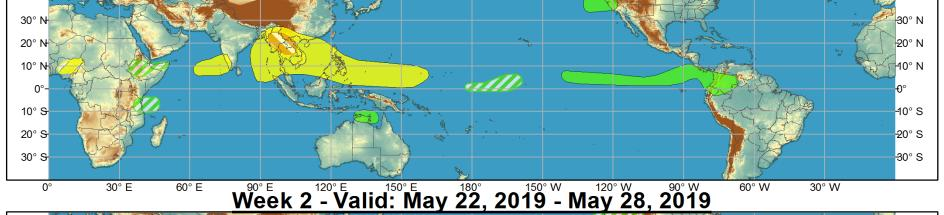
• Although an amplified mid-latitude trough is the major contributor to a wet pattern over the West the next two weeks, enhanced moisture from the subtropics is consistent with MJO evolution and El Niño.

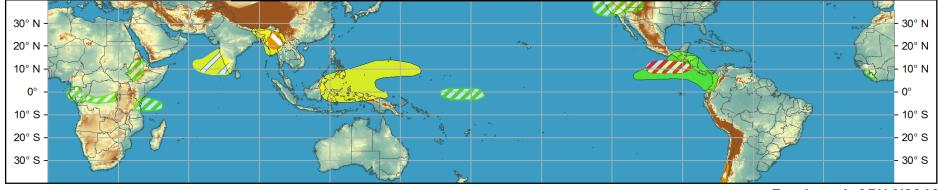


Global Tropics Hazards and Benefits Outlook - Climate Prediction Center









Confidence High Moderate Produced: 05/14/2019

Forecaster: Pugh

Tropical Cyclone Formation Development of a tropical cyclone (tropical depression - TD, or greater strength).

Weekly total rainfall in the lower third of the historical range.

7-day mean temperatures in the upper third of the historical range.

7-day mean temperatures in the lower third of the historical range.

Product is updated once per week, except from 6/1 - 11/30 for the region from 120E to 0, 0 to 40N. The product targets broad scale conditions integrated over a 7-day period for US interests only. Consult your local responsible forecast agency.



Below-average rainfall

Above-normal temperatures

Below-normal temperatures













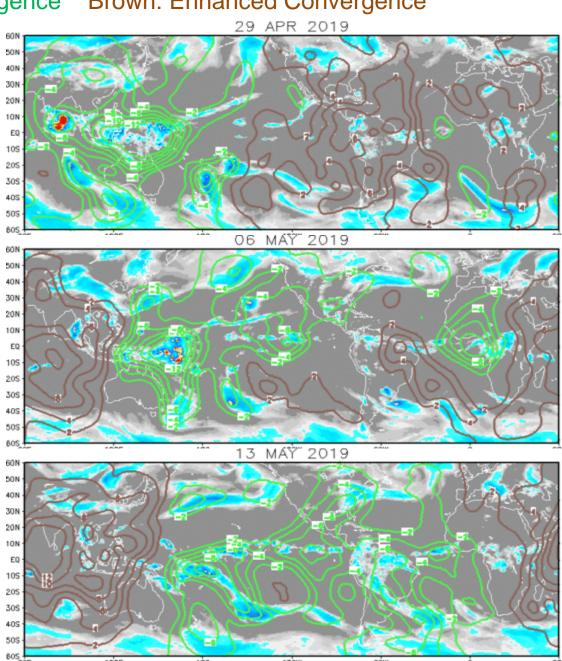
IR Satellite & 200-hpa Velocity Potential Anomalies

Green: Enhanced Divergence Brown: Enhanced Convergence

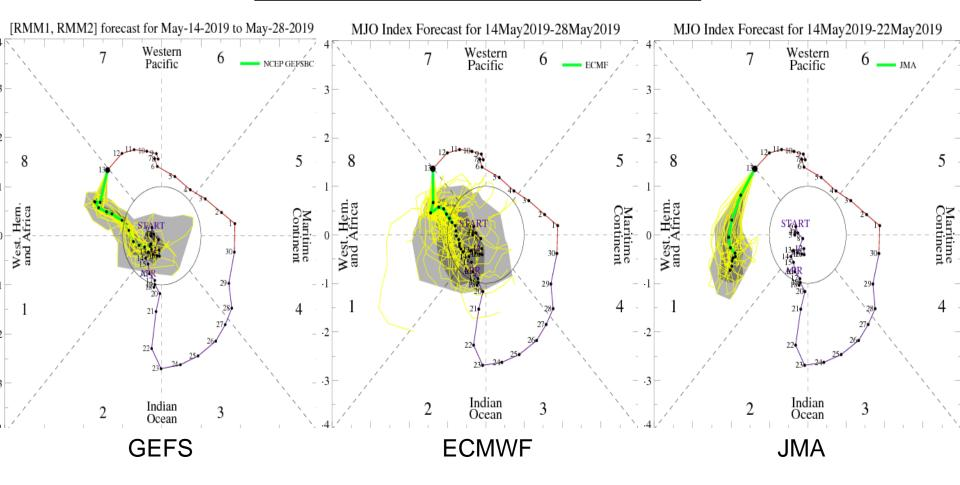
Continued coherent wave-1 pattern indicative of a robust MJO, with enhanced convection from the Indian Ocean through West Pacific.

Shift to somewhat more of a wave-2 pattern, with a Rossby wave over Africa partially to blame for the split.

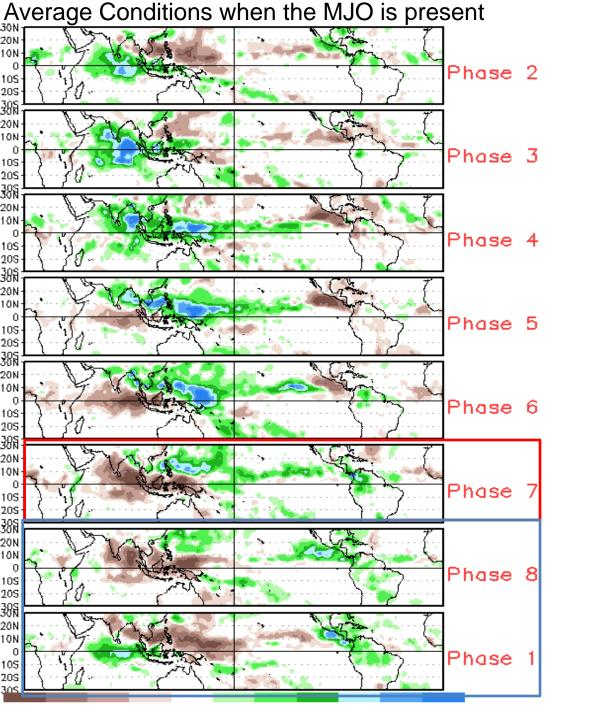
Constructive interference between the MJO and El Niño resulted in a coherent pattern spatially with large anomalies.



MJO Observation/Forecast



The GEFS and ECMWF models indicate continued eastward propagation of the MJO during the next two weeks albeit with a decrease in amplitude.

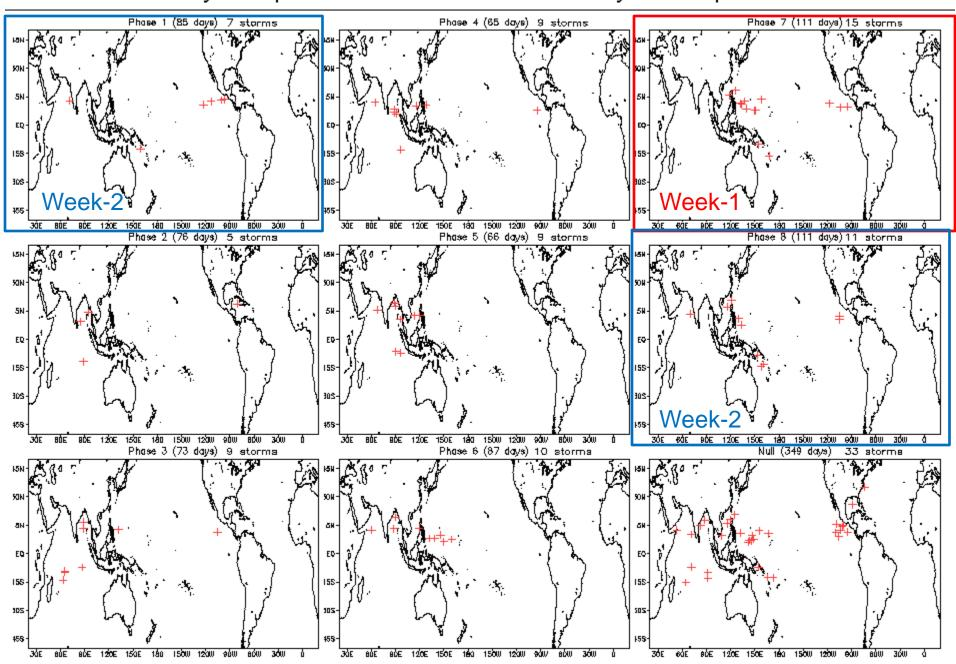


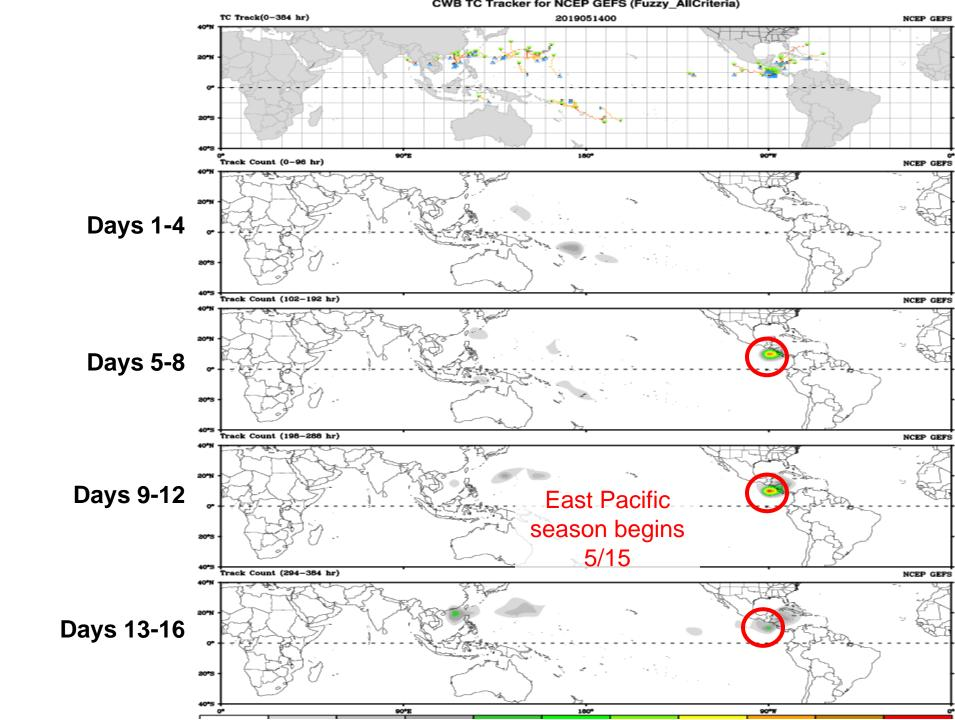
Week-1: Phase 7

Week-2: Phases 8/1

CAVEAT: These panels are representative of robust MJO events.

May Tropical Storm Formation by MJO phase

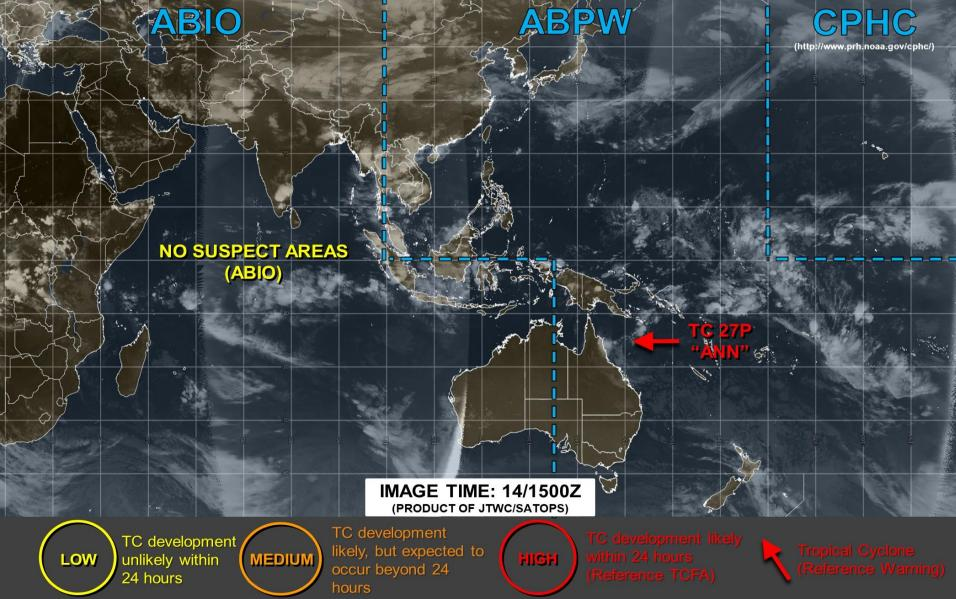




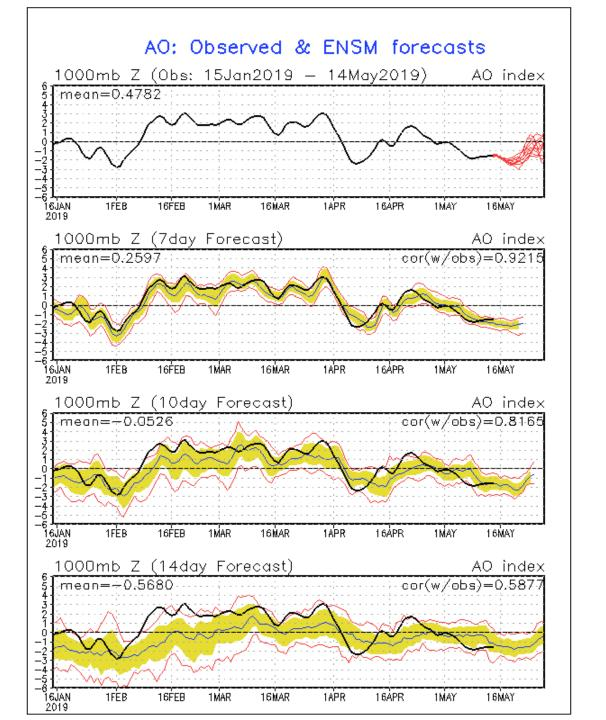


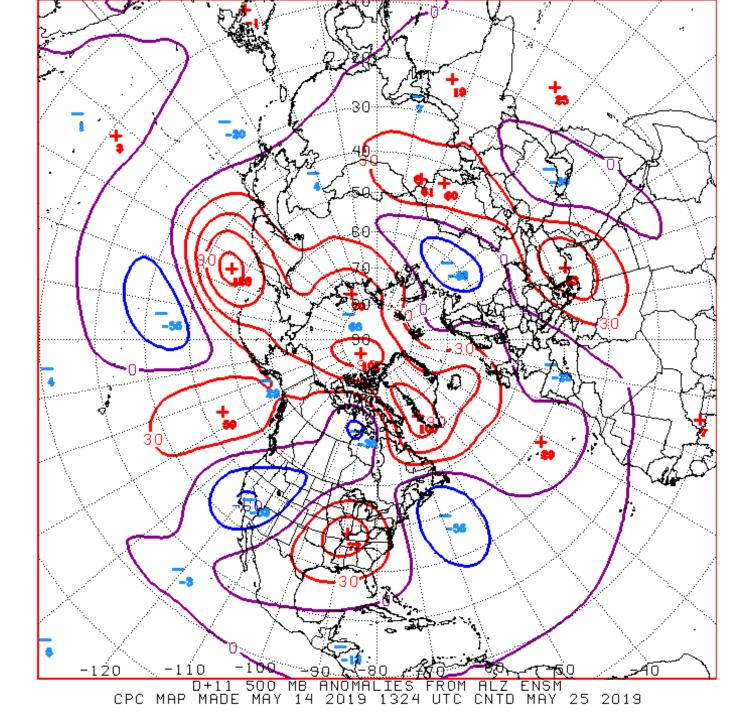
JOINT TYPHOON WARNING CENTER



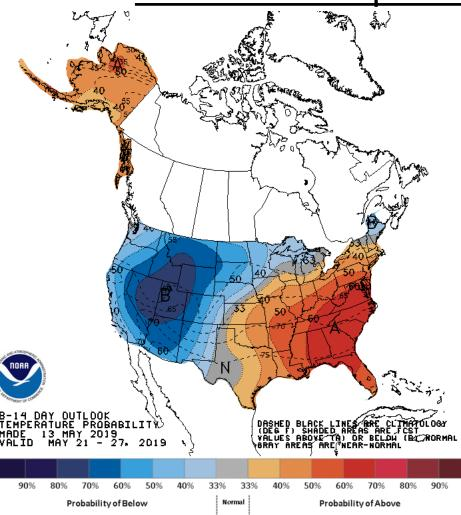


Connections to U.S. Impacts

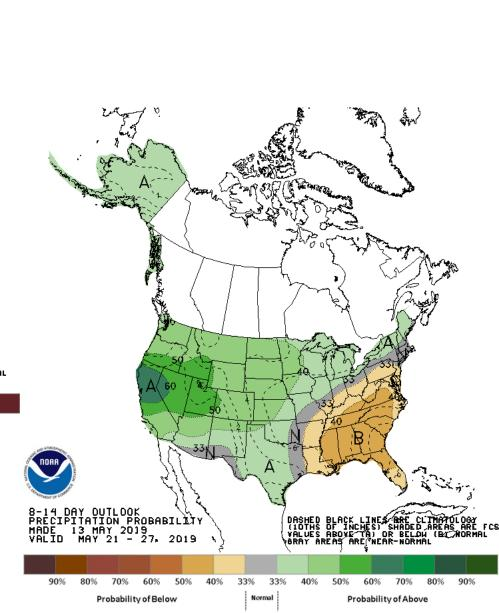




Week 2 - Temperature and Precipitation



Relatively cool, wet pattern persists through week-2 across the West, while summer-like heat arrives across the Southeast

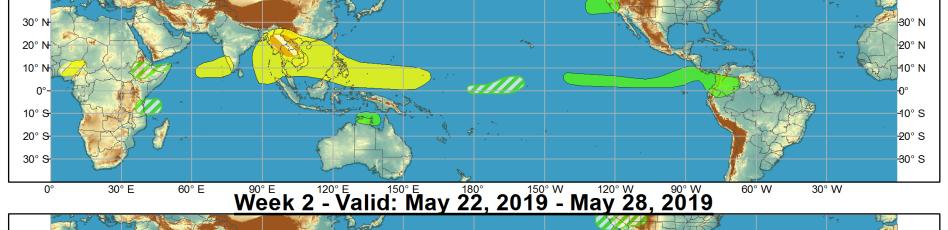


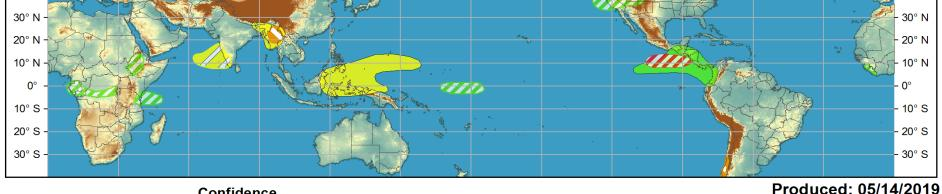


Global Tropics Hazards and Benefits Outlook - Climate Prediction Center









Confidence High Moderate

Development of a tropical cyclone (tropical depression - TD, or greater strength).

Tropical Cyclone Formation

Above-average rainfall Weekly total rainfall in the upper third of the historical range.

Below-average rainfall Weekly total rainfall in the lower third of the historical range.

7-day mean temperatures in the upper third of the historical range.

Below-normal temperatures 7-day mean temperatures in the lower third of the historical range.

Product is updated once per week, except from 6/1 - 11/30 for the region from 120E to 0, 0 to 40N. The product targets broad scale conditions integrated over a 7-day period for US interests only. Consult your local responsible forecast agency.



Above-normal temperatures











Forecaster: Pugh

