The wintertime Eastern North Pacific Subtropical High as a reliable precursor for summertime pan-Western drought conditions over two years

> Matthew D. LaPlante associate professor of journalism PhD student in climate science Utah State University

























Geophysical Research Letters'

Research Letter | @ Full Access

Fewer Troughs, Not More Ridges, Have Led to a Drying Trend in the Western United States

Wei Zhang 😄, Vittal Hari, Simon S-Y Wang, Matthew D. LaPlante, Grigg Garfin, Grace Affram, Rohini Kumar

First Judilished: 28 December 2021 | https://doi.org/10.1029/2021GL097089

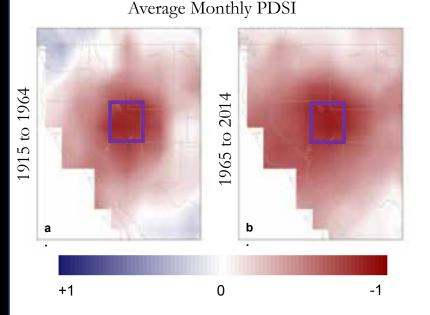






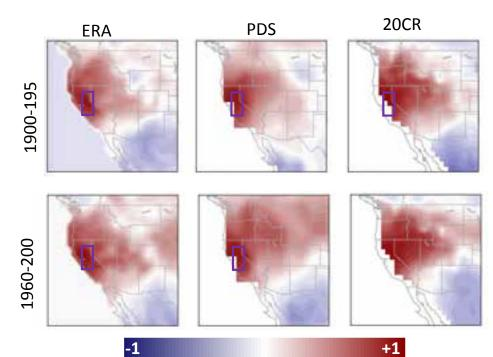


Soil moisture in Utah is increasingly correlated to the wider U.S. West

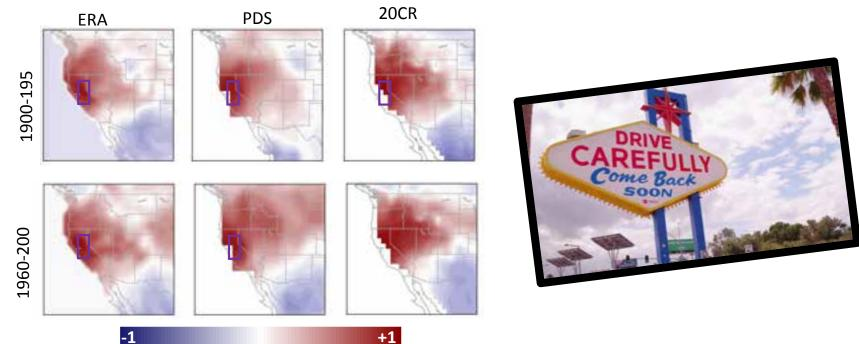




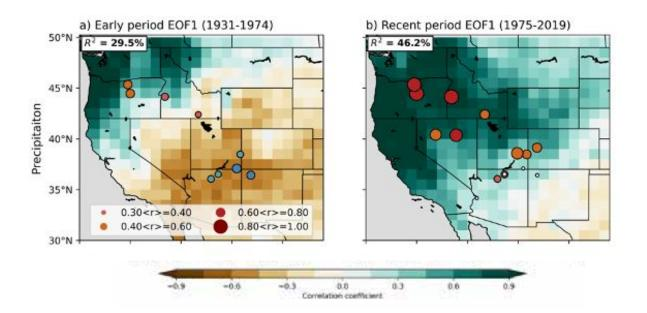
Soil moisture in California is increasingly correlated to the wider U.S. West



Soil moisture in California is increasingly correlated to the wider U.S. West



Emergence of a decadal hydroclimate regime in the western United States



Stuivenvolt-Allen, et al, (PP)





Drawing the short straw(berry)?









Thei's farming': After facing drought last peat; Weakington farmers contend with cold deleging trops in the new season



and a second s

NAME AND ADDRESS OF TAXABLE PARTY.

And shares that have accounted to the first of the second state of

ALXY 4427-101254-10165353-10165253-10100000-001-0014000-1000



Drought pushes California farmers and rambers to allopt to a driar future to the future to the



the strength of the strength o

series being many and series has seen internet water

Table constraint, les print 2 d'auges de la constraint entres en altra faite de la constraint de la constra

In 2010 state was common from these control for share the following filling and to prove a particular provide the state of the state

Agriculture at (widespread) risk



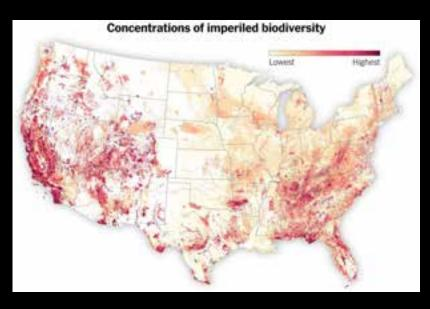




Species at (widespread) risk



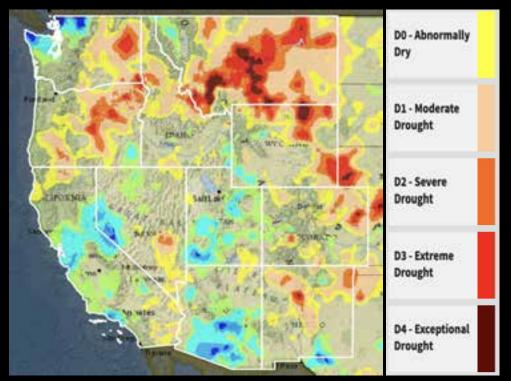






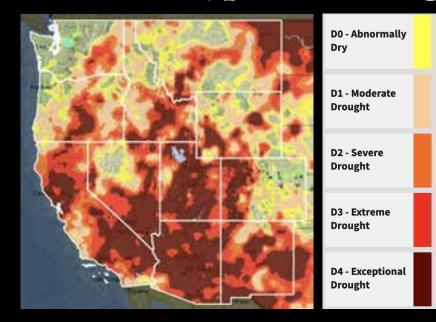


Sub-regional drought

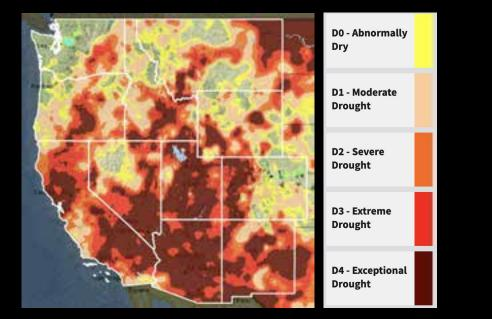


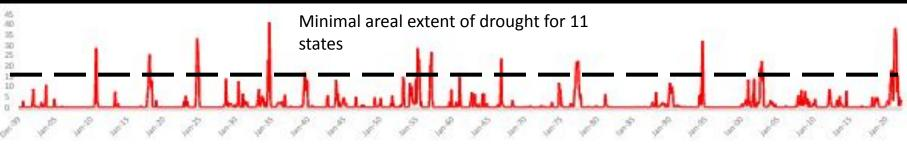
September 2022

2021 as an archetype for 'droughternauts'

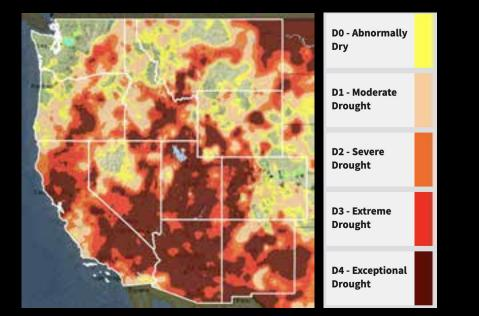



2021 as an archetype for 'droughternauts'





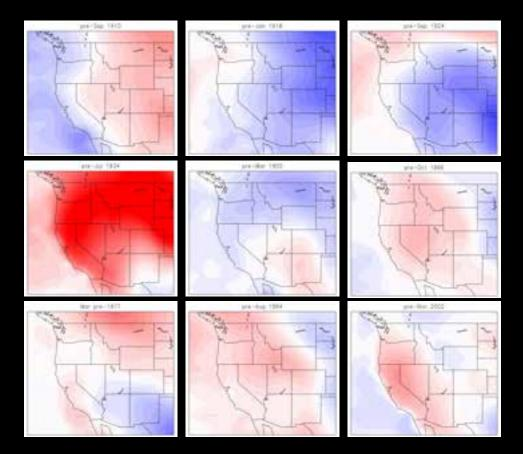
2021 as an archetype for 'droughternauts'

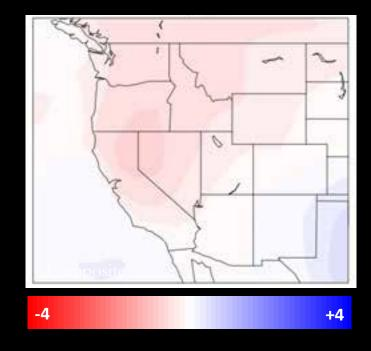




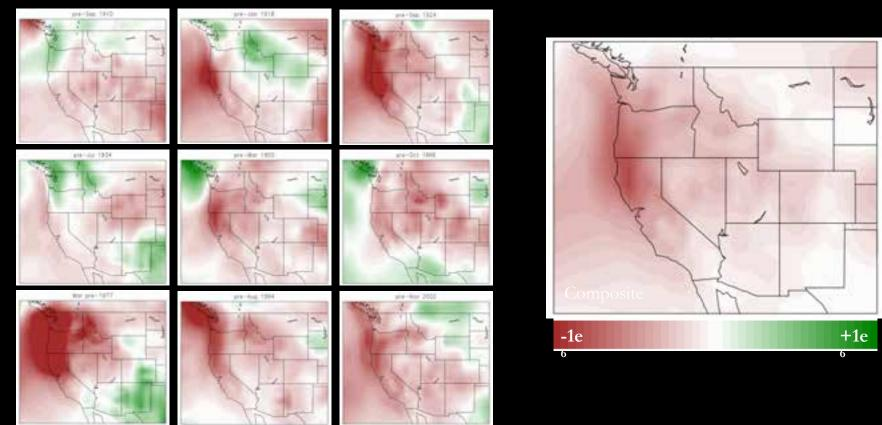
Temp anoms* 1-yr avg preceding proto-apex months

(NOAA-CIRES-DOE 20th Century Reanalysis V3)

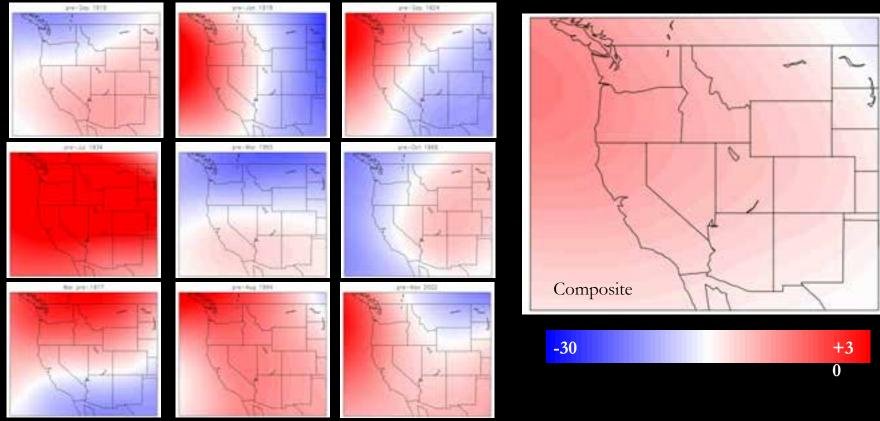




Precip rate anoms* 1-yr avg preceding proto-apex months (NOAA-CIRES-DOE 20th Century Reanalysis V3)

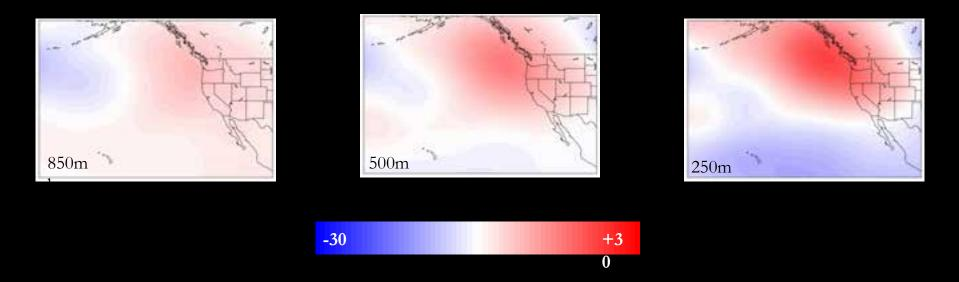


GPH@500mb anoms* 1-yr avg preceding proto-apex months (NOAA-CIRES-DOE 20th Century Reanalysis V3)



GPH anoms* 1-yr avg preceding proto-apex months

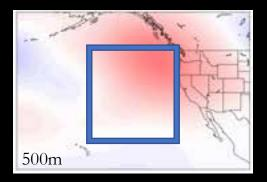
(NOAA-CIRES-DOE 20th Century Reanalysis V3)

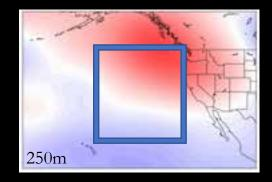


GPH anoms* 1-yr avg preceding proto-apex months

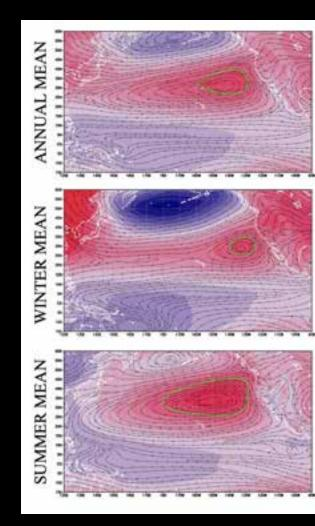
(NOAA-CIRES-DOE 20th Century Reanalysis V3)





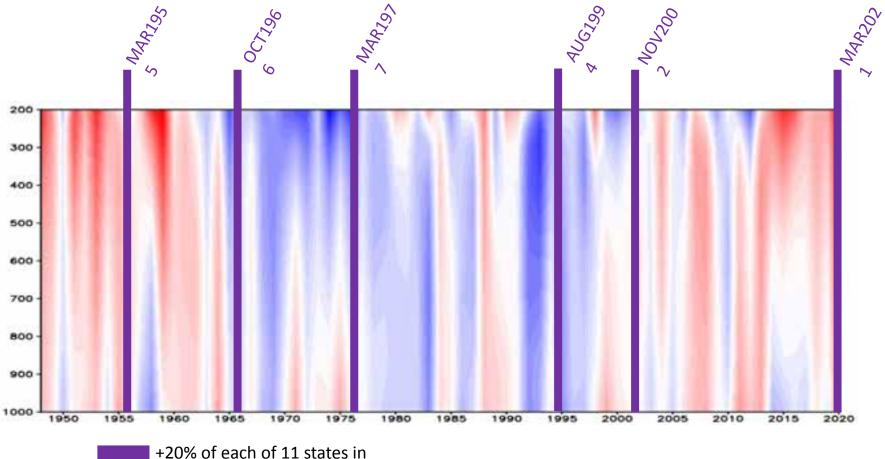




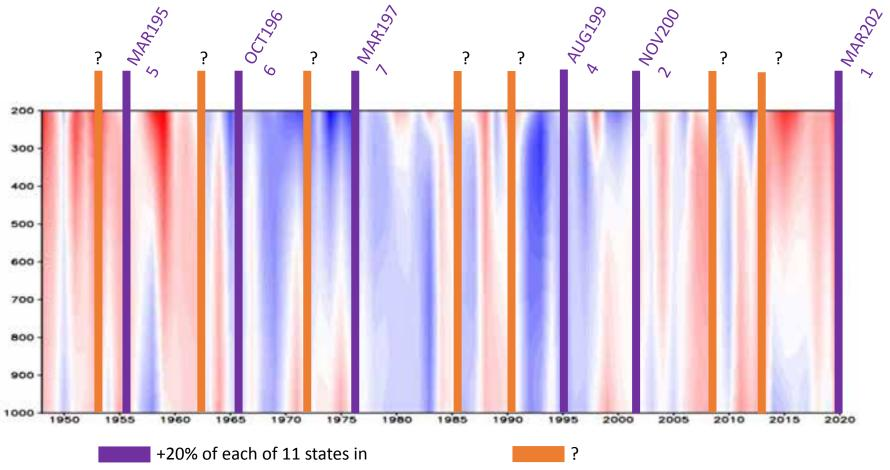


Green — sea level pressure intensity center Black — Circulations at 850 mb

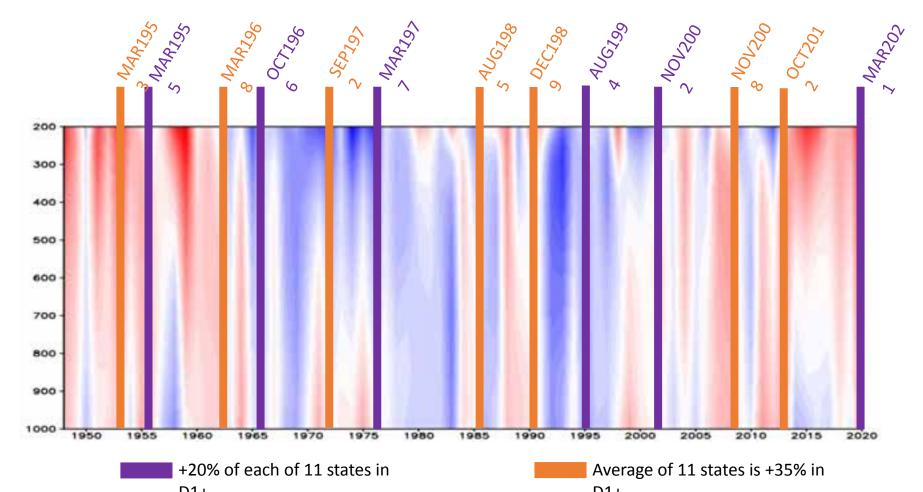
Pressure anomalies in the Eastern North Pacific High




Pressure anomalies in the Eastern North Pacific High



Pressure anomalies in the Eastern North Pacific High

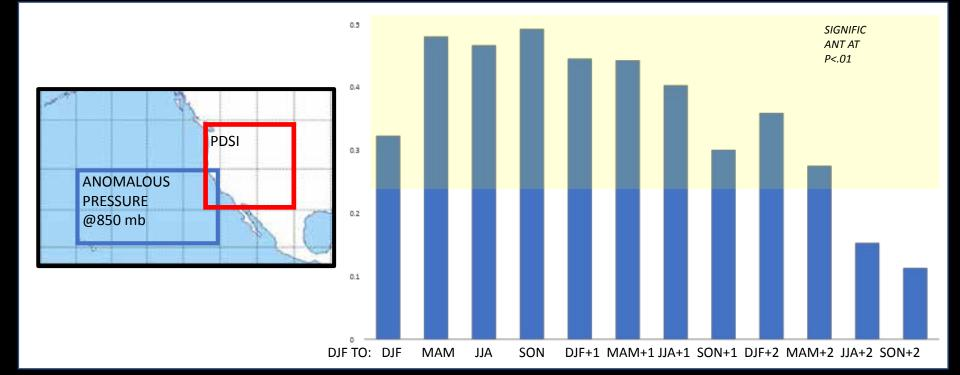




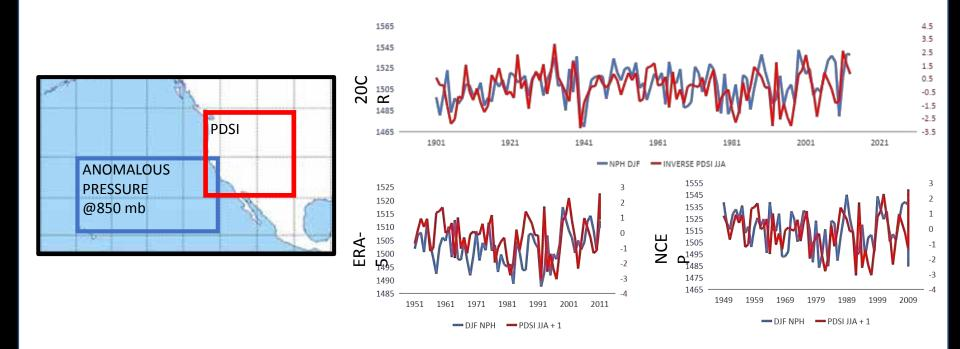


DJF TO DJF	-0.322810402	MAM TO MAM	-0.250177723	ALL OT ALL	-0.21024898	SON TO SON	-0.113691531
DJF TO MAM	-0.480277744	ALL OT MAM	-0.269103677	JJA TO SON	-0.2010945	SON TO DJF	-0.073233653
DJF TO JJA	-0.466293428	MAM TO SON	-0.278965666	JJA TO DJF	-0.214652395	SON TO MAM	-0.177486692
DJF TO SON	-0.492522086	MAM TO DJF	-0.320140948	JJA TO MAM	-0.28040872	SON TO JJA	-0.202564176
DJF TO DJF + 1	-0.445114885	MAM TO MAM +1	-0.250177723	JJA TO JJA +1	-0.217486526	SON TO SON +1	-0.235281834
DJF TO MAM +1	-0.442850576	MAM TO JJA +1	-0.34026712	JJA TO SON +1	-0.164547353	SON TO DJF +1	-0.274435022
DJF TO JJA +1	-0.402875209	MAM TO SON + 1	-0.236421927	JJA TO DJF + 1	-0.2274889	SON TO MAM +1	-0.27436541
DJF TO SON + 1	-0.300754494	MAM TO DJF + 1	-0.282253761	JJA TO MAM +1	-0.207921722	SON TO JJA +1	-0.25930981
DJF TO DJF +2	-0.358942967	MAM TO MAM + 2	-0.212170549	JJA TO JJA +2	-0.151751294	SON TO SON +2	-0.160551234
DJF TO MAM +2	-0.275232533	MAM TO JJA + 2	-0.123363688	JJA TO SON +2	-0.039060907	SON TO DJF +2	-0.149822867
DJF TO JJA +2	-0.152796401	MAM TO SON + 2	-0.063773319	JJA TO DJF +2	-0.01269312	SON TO MAM +2	-0.106065063
DJF TO SON +2	-0.112881674	MAM TO DJF + 2	-0.102493435	JJA TO MAM +2	-0.04264767	SON TO JJA +2	-0.085357817

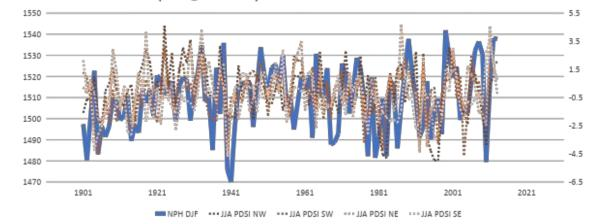
The wintertime Eastern North Pacific Subtropical High as a reliable precursor for summertime pan-Western drought conditions over two years



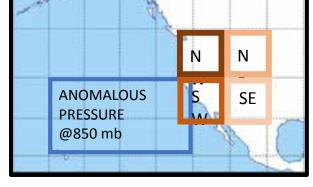
The wintertime Eastern North Pacific Subtropical High as a reliable precursor for summertime pan-Western drought conditions over two years



The wintertime Eastern North Pacific Subtropical High as a reliable precursor for summertime pan-Western drought conditions over two years



NPH(DJF@850mb) AND PDSI SIX SEASONS LATER





What's the story?

• When it comes to drought in the West, we're increasingly in this together

• Conditions in the East Pacific may offer some warning that things are about to "hit the fan" The wintertime Eastern North Pacific Subtropical High as a reliable precursor for summertime pan-Western drought conditions over two years

> Matthew D. LaPlante associate professor of journalism PhD student in climate science Utah State University matthew.laplante@usu.edu