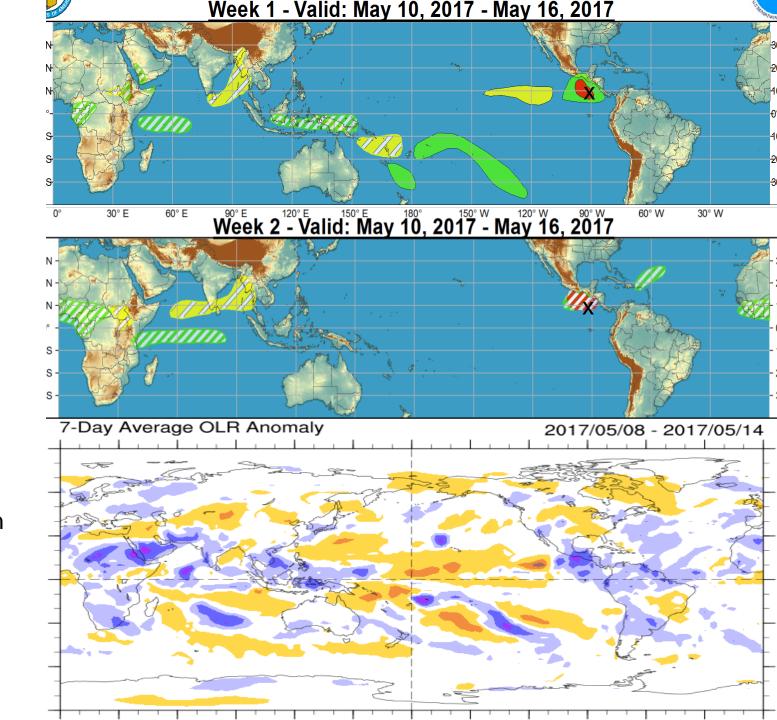
Global Tropics Hazards And Benefits Outlook <u>5/16/2017</u>

Matthew Rosencrans

<u>Outline</u>

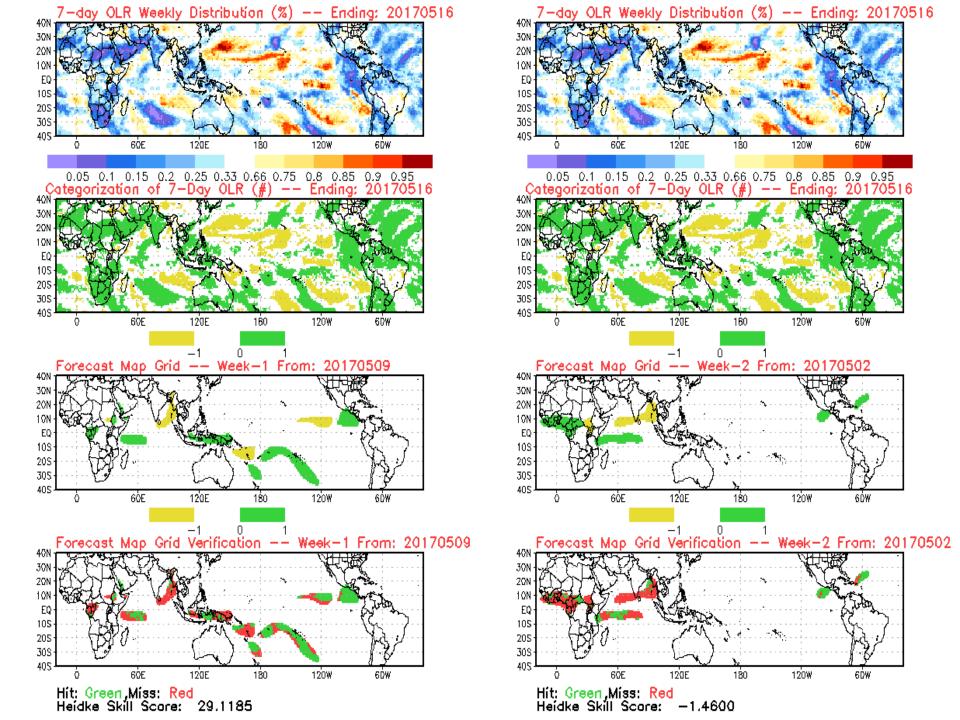
- 1. Review of Recent Conditions
- 2. Synopsis of Climate Modes
- 3. GTH Outlook and Forecast Discussion
- 4. Connections to U.S. Impacts

Outlook Review



Cool shading More clouds/rain

Warm shading Less clouds/rain



Synopsis of Climate Modes

ENSO:

 ENSO-neutral and El Niño are nearly equally favored during the Northern Hemisphere summer and fall 2017

MJO and other subseasonal tropical variability:

- The MJO remained of moderate strength, and propagated to the Indian Ocean.
- Dynamical models indicate a weakening of the signal in Week-1, then a weak to moderate signal in Week-2. Uncertainty is slightly higher over the Maritime Continent, as an Equatorial Rossby Wave and Kelvin wave are also impacting that region.

Extratropics:

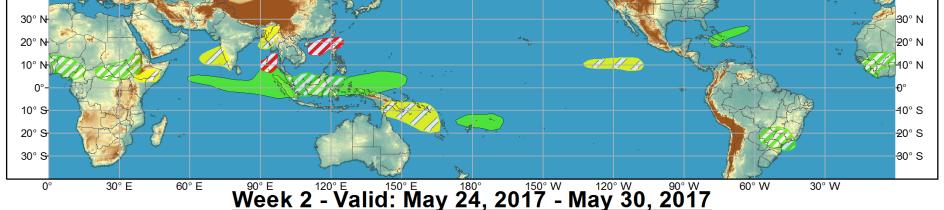
• The extended range temperature and precipitation forecasts for the U.S. are not likely to be impacted by MJO activity (lagged impacts from Phase 3 are minimal over North America in the 5-15 day time period.)



Global Tropics Hazards and Benefits Outlook - Climate Prediction Center









Confidence High Moderate Produced: 05/16/2017

Forecaster: Rosencrans

Tropical Cyclone Formation Development of a tropical cyclone (tropical depression - TD, or greater strength).

Above-average rainfall Weekly total rainfall in the upper third of the historical range.

Weekly total rainfall in the lower third of the historical range.

7-day mean temperatures in the upper third of the historical range.

7-day mean temperatures in the lower third of the historical range.

Product is updated once per week, except from 6/1 - 11/30 for the region from 120E to 0, 0 to 40N. The product targets broad scale conditions integrated over a 7-day period for US interests only. Consult your local responsible forecast agency.



Below-average rainfall

Above-normal temperatures

Below-normal temperatures













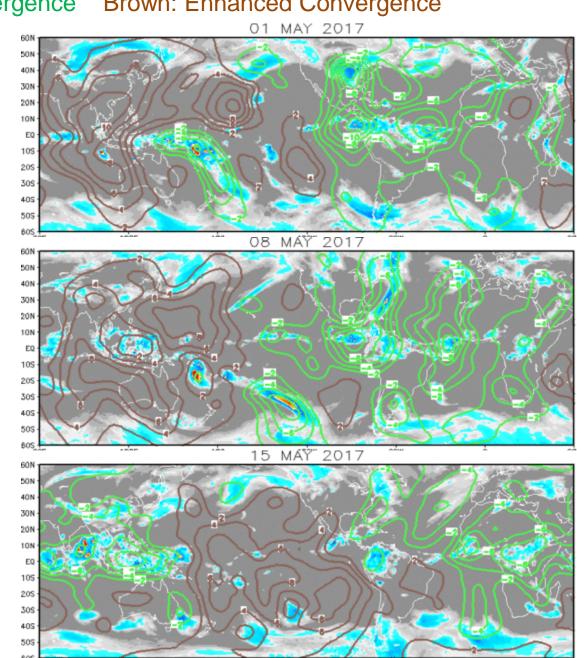
IR Satellite & 200-hpa Velocity Potential Anomalies

Green: Enhanced Divergence Brown: Enhanced Convergence

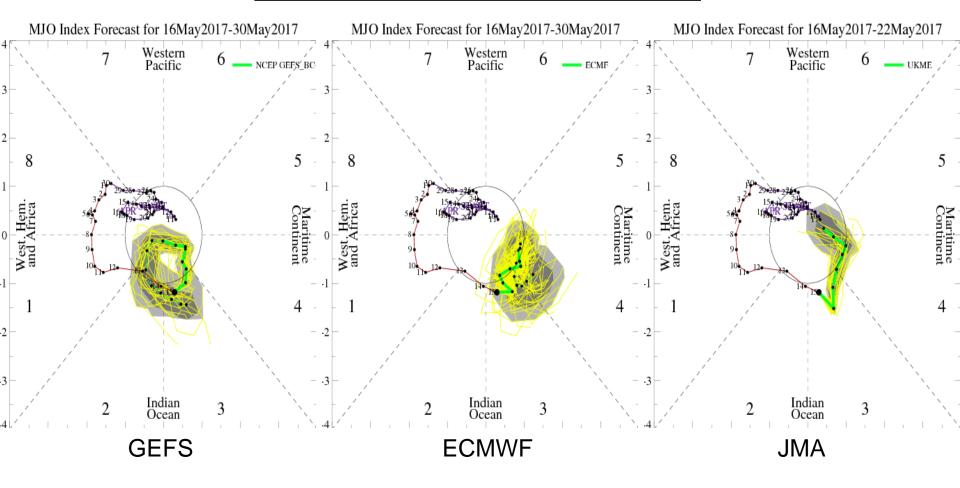
Wave-2 not projecting onto MJO. Enhanced convection over western Pacific and Southern Africa.

Wave-2 with an MJO projection. Enhanced convection over southwest Pacific and Americas to Africa.

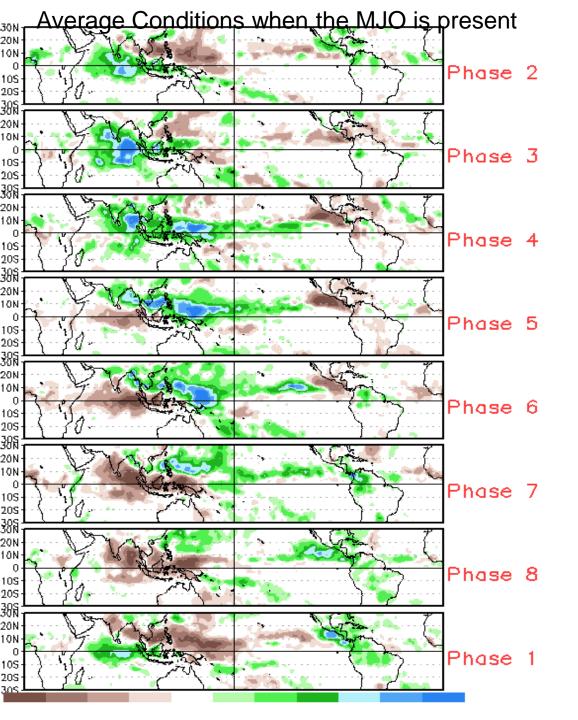
Wave-1 with a moderate MJO projection.



MJO Observation/Forecast



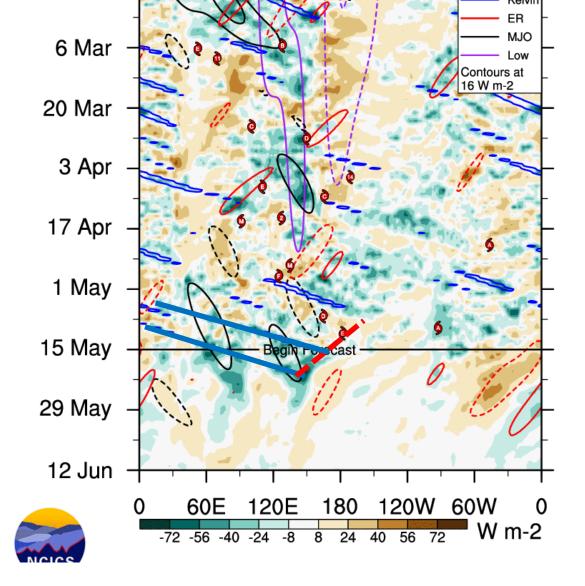
Wheeler-Hendon based analyses of model forecasts indicate propagation to the east. Divergence in how the models handle interaction with westward moving modes.

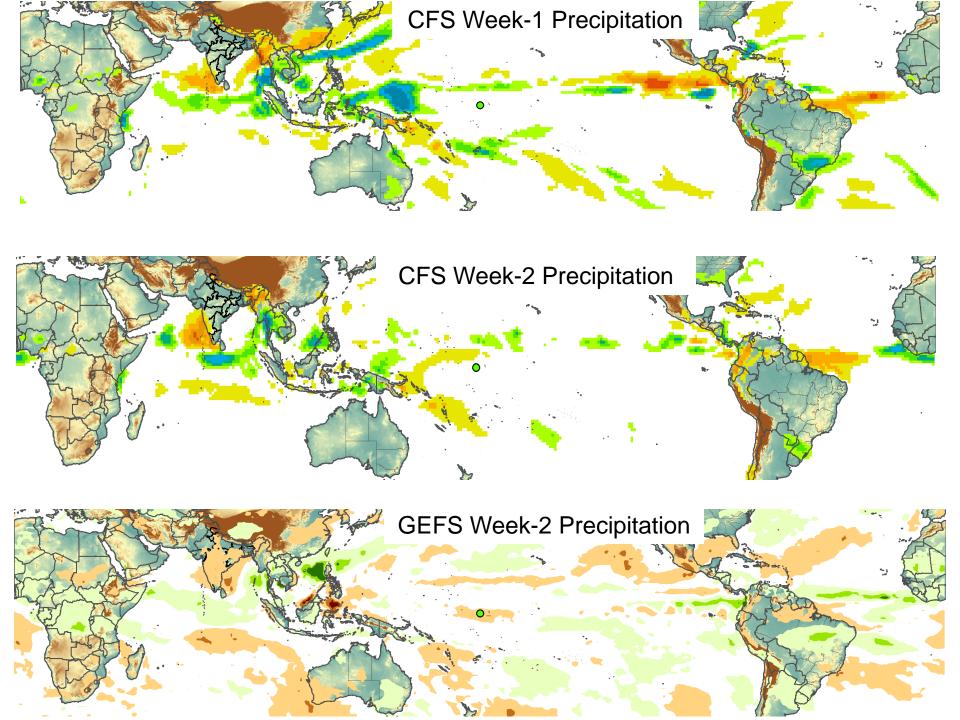


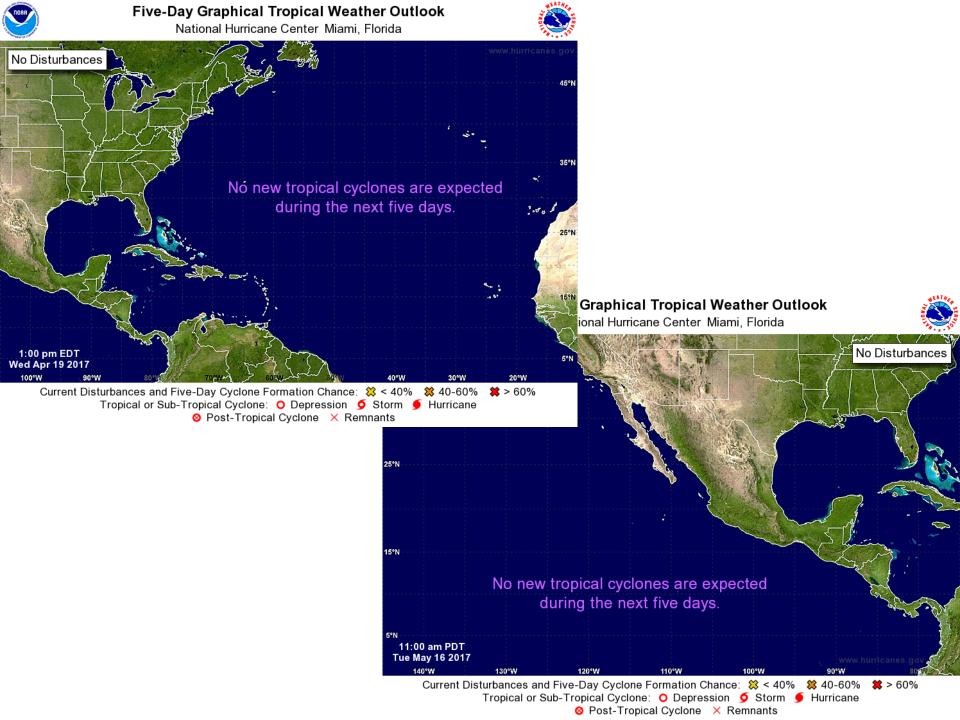
CAVEAT: These panels are representative of robust MJO events.

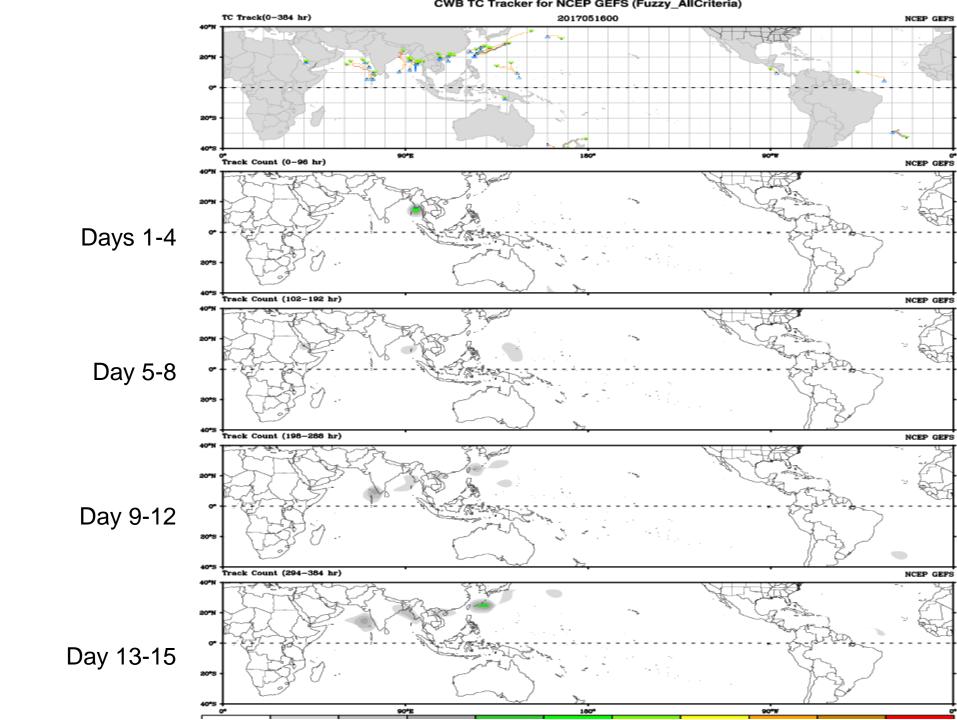
MJO, Rossby wave and Kelvin wave having an influence

Low-frequency pattern less of an influence

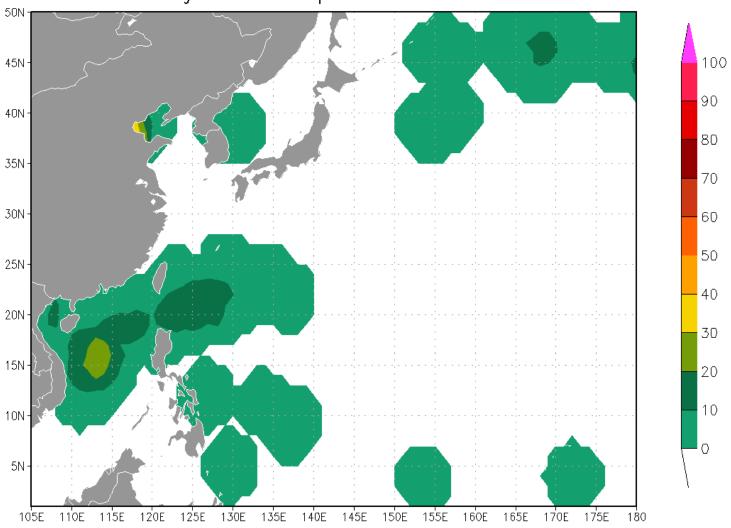




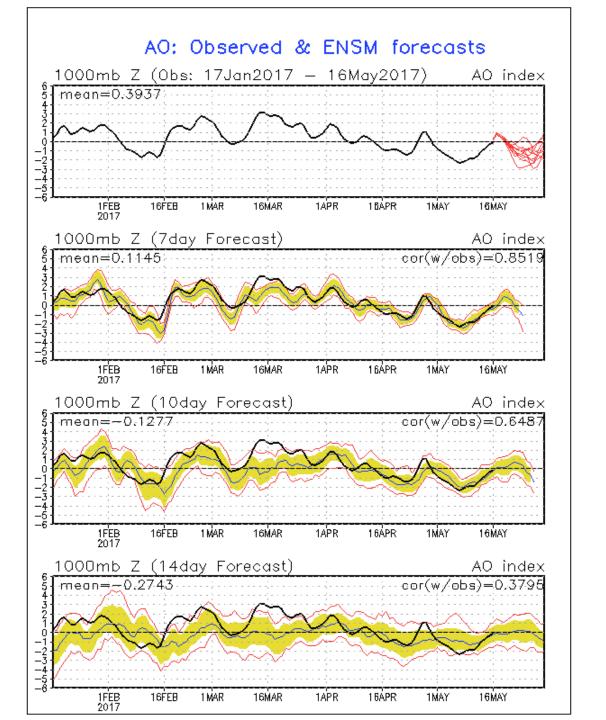




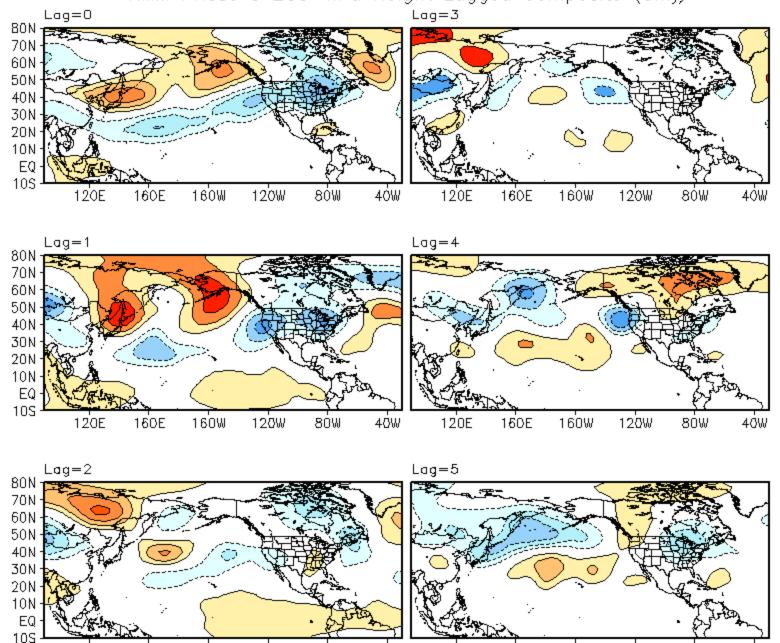
Ensemble-based Probability (%) of TC genesis using these global ensembles: NCEP CMC ECMWF For forecasts during the 00-120h period from initial time = 2017051600



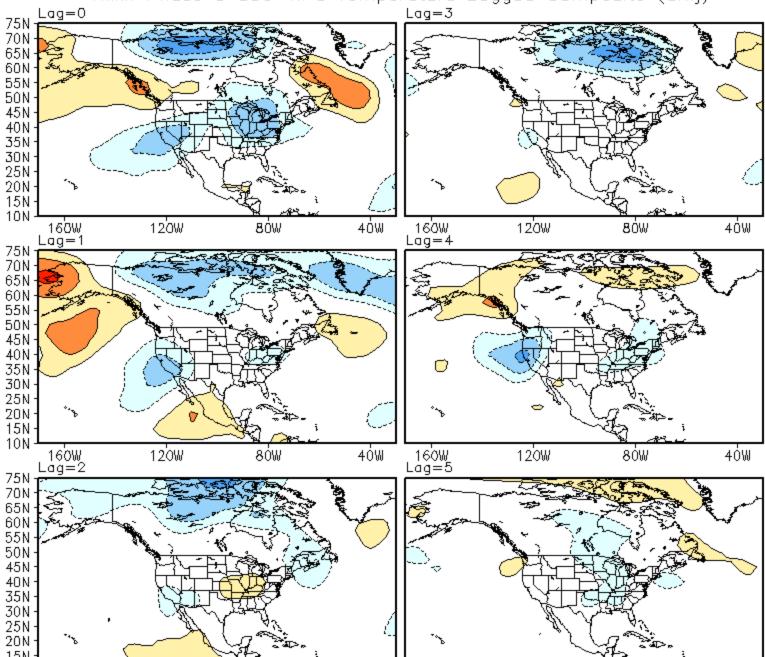
Connections to U.S. Impacts

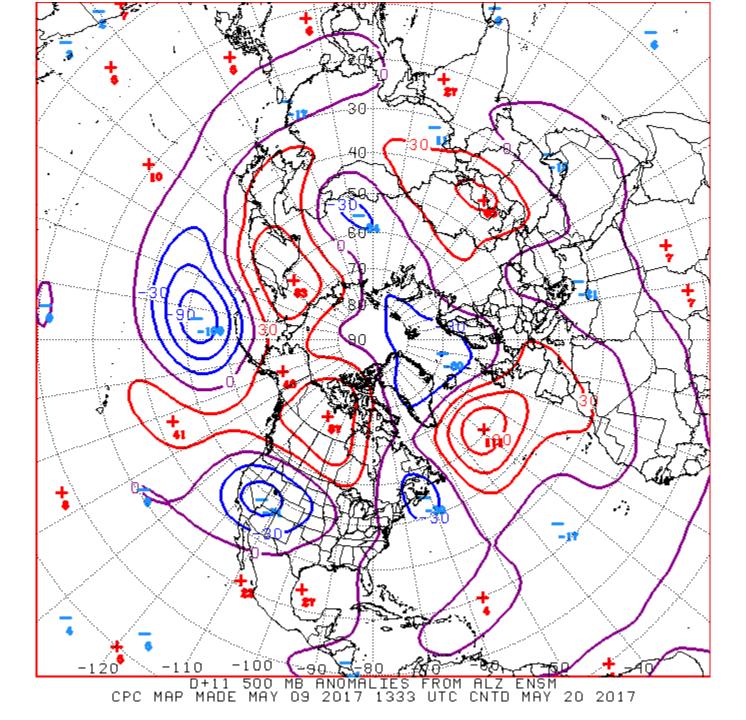


RMM Phase 3 200-hPa Height Lagged Composite (amj)

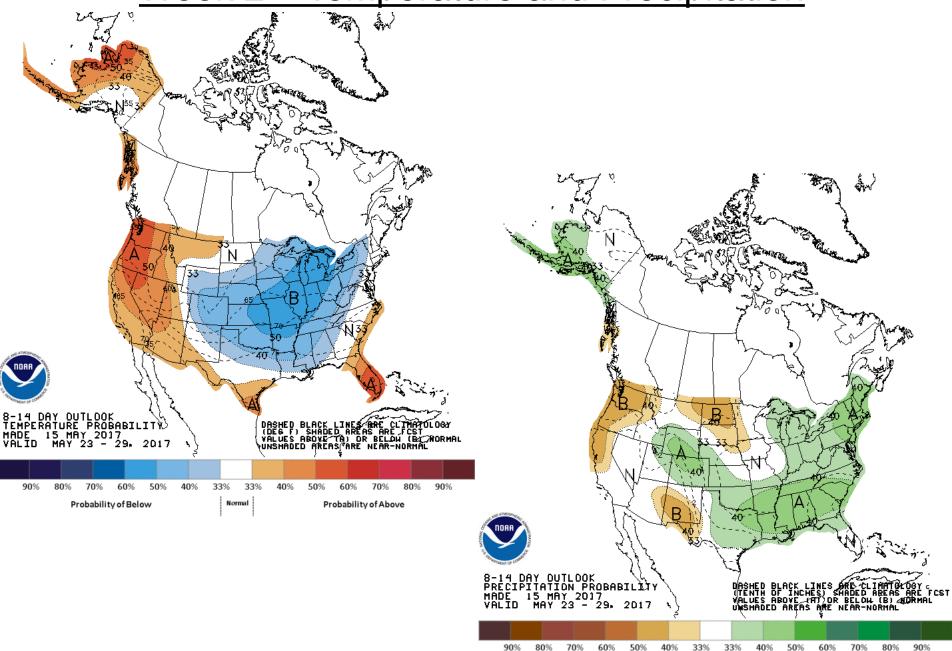


RMM Phase 3 850-hPa Temperature Lagged Composite (amj)





Week 2 - Temperature and Precipitation



Probability of Below

Normal

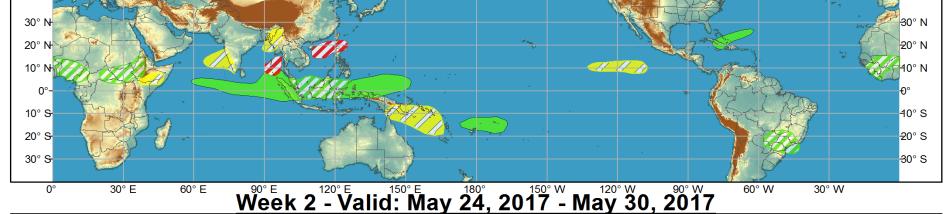
Probability of Above

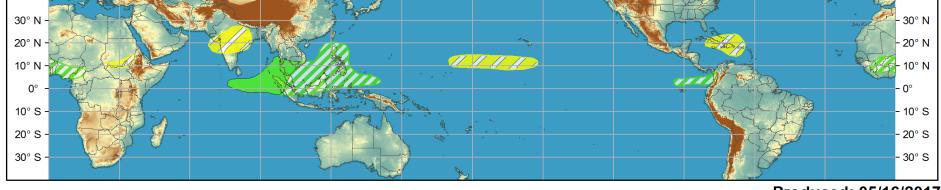


Global Tropics Hazards and Benefits Outlook - Climate Prediction Center









Confidence High Moderate Produced: 05/16/2017

Forecaster: Rosencrans

Tropical Cyclone Formation Development of a tropical cyclone (tropical depression - TD, or greater strength).

Weekly total rainfall in the lower third of the historical range.

7-day mean temperatures in the upper third of the historical range.

Below-normal temperatures 7-day mean temperatures in the lower third of the historical range.

Product is updated once per week, except from 6/1 - 11/30 for the region from 120E to 0, 0 to 40N. The product targets broad scale conditions integrated over a 7-day period for US interests only. Consult your local responsible forecast agency.



Below-average rainfall

Above-normal temperatures











